

# Journal Of Contemporary Urban Affairs

2018, Volume 2, Number 1, pages 102–112

# The Pedestrianisation and Its Relation with Enhancing **Walkability in Urban Spaces**

MA. NAJMALDIN HUSSEIN 1

<sup>1</sup> Department of Architecture, Faculty of Architecture, Eastern Mediterranean University, Turkey E mail: najmaldin.hussein@gmail.com

### ARTICLEINFO:

Article history: Received 20 June 2017 Accepted 20 August 2017 Available online 25 September 2017

#### Keywords:

Walkability; Pedestrianisation; Safety; Quality of urban environment.

This work is licensed under a Creative Commons Attribution NonCommercial - NoDerivs 4.0. "CC-BY-NC-ND"

#### ABSTRACT

The study aimed to answer the question of how pedestrianisation can influence walkability to increasing physical activity vitality and livability of urban spaces. Therefore, after the theoretical understanding of the framework of the research, the study will focus on experimental research on the Salamis rode of Famagusta to assess the problems of walkability in the street to propose a sustainable and human friendly solution for this area. The main aim of the research is to find what is the interrelation between pedestrianisation in public urban spaces and walkability? Therefore, it concludes that walkability as a part of pedestrianisation scheme will lead to increase the quality of the urban environment by increasing safety and organization in urban infra-instructors.

JOURNAL OF CONTEMPORARY URBAN AFFAIRS (2018) 2(1), 102-112. https://doi.org/10.25034/ijcua.2018.3666

www.ijcua.com

Copyright © 2017 Journal Of Contemporary Urban Affairs. All rights reserved

# 1. Introduction

Due to increasing the vehicular traffic in the contemporary urban spaces, it creates lots of problems for its users. These problems effects on the ability of walking in space by increasing noise and decreasing safety in the environment. As a result the vitality and livability of urban spaces will decrease and people will also lose sense place which is the result of unsustainability in spaces. This research after a theoretical understanding of the pedestrianisation and its relation with walkability in urban spaces will introduce a model of assessment in public urban spaces. Consequently, the study will apply the model in the context of Famagusta. The output of the study will also be useful for urban designer and architectures to understating the problems which lack of walkability might appeared for its users the fore it will propose long term and short term proposal to increase walkability in urban spaces and especially in Salamis Road of Famagusta.

# 2. Literature Review

# 2.1. The Role of Pedestrian Walkable Streets in **Urban Sustainable Development**

Appleyard (1981) in his book "livable streets" claims that streets should have social functions as well as facility functions. Gehl (1987) discusses about the appropriate planning of streets for pedestrian by highlighting social activities. Simpson (1988) believes that developing old city centres might increase walkability and the quality of urban spaces. in this regard, Bahreini (1998, 292) states that, Street related issues are selfgoverning subjects in new urbanism, as well as safety, social aspects, attraction, pedestrians, mixed land uses. Previously, cities were recognised by its tall and huge building and construction, but nowadays pedestrian streets

#### \*Corresponding Author:

Department of Architecture, Eastern Mediterranean University, Famagusta, Mersin 10, Turkey

E-mail address: najmaldin.hussein@gmail.com



are the main streets to identify the identity and characteristic of a city.

Compensations of pedestrianized streets and alleys presents the flexibility, exhilaration, dynamism comfort, breezing, clarity, connection, not using unsustainable energy resources,

reliability. Table 1 illustrates the role of pedestrianisation in increasing the quality of urban environment.

**Table 1.** The role of pedestrianisation in increasing the quality of urban environment.

Environmental importance	Definition	Role
Preventing pollutions and activate people	Most contemporary cities are automobile oriented which lead to less activities and high risk(Ahmadi,Habib,2007).  (Montgomery, et al,2008)	The role of physical and mental health
Increasing public control on environment and preventing harms	Pedestrian streets are beds of social interactions which increase public control and lower crime and disorders(Ahmadi,Habib,2007).  (Montgomery, et al,2008)	Social role
Decreasing fuel consumption, traffic, etc	Pedestrian streets affect economic issues seriously and cause citizens' interaction with financial landuses.	Economic role
Decreasing unsustainable energy consumption and CO <sub>2</sub> production, increasing greeneries	25% of pollutions rise from automobiles while transportation system energy consumption is about 12% in different countries(Ahmadi,Habib,2007).  (Montgomery, et al,2008)	Ecologic role
Comfort, vitality, exhilaration, linked natural and human made environments	Pedestrian spheres pave the ways for social interactions which create memories. They strengthens people' image of the city(Ahmadi,Habib,2007).  (Montgomery, et al,2008)	Perceptual role
Decreasing pollutants, conserving land, optimizing transportation system	Using non-motorized vehicles affects quality of life severely(Ahmadi,Habib,2007). (Montgomery, et al,2008)	Non-motorized vehicles
Compatibility with ecology, being inclined to walking, reduce the use of cars	Walking is healthiest and cheapest way of moving in cities, in harmony with the environment(Montgomery, et al,2008).	Proper spaces for walking
Using clean energies, meeting needs by walking, decreasing trips and contamination	Vehicles need to be environment-friendly, have low energy consumption with no sound pollution and be safe for the users. Optimized management is necessary for each city, designed for human priorities.	Trip management using pedestrainizatio n

# 2.2 Walkability and Its Interrelation between Quality of Urban Environment

Gehl (1996) defined social activity while two people are together in one specific place. So the purpose of being with each other might vary. The meeting is somehow represent as a seed for social forms activities. inclusive of This construction is important in relate to pedestrianisation. Even if the physical component and its organization does not have a direct effect on the quality of urban environment and intensity. By respecting to the outcomes of pedestrianisation can affect the possibilities for meeting, seeing, and hearing people.

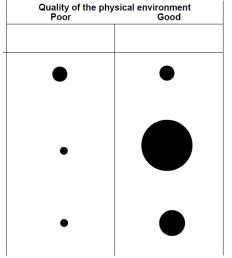


Figure 1. The interrelation between walkability and quality if physical environment based on Gehl, 1996.



In this regard it is hypothesized in this research that the quality of public urban spaces has direct relation with walkability in urban spaces. It means that in order to increase the amount of users in urban spaces. The environment should fulfill people's requirements by applying the principals of pedestrianisation.

#### 3. Pedestrianisation

Pedestrianisation is a process of closing streets to vehicle traffic. It might be during certain hours or permanently. - Pedestrianisation improves safety and accessibility for pedestrians. From the other hand it brings larger environmental, economic and social benefits for its cities. It develops public health by preparing a chances of physical activity over traffic safety and active transport. Pedestrianisation by decreasing traffic and the cars on the road helps to decrease greenhouse gas. Therefore it mitigate global climate change. Lastly, pedestrianisation help to fosters businesses in small scale and economic growth by considering cultural exchange and tourism. By combination and implementation pedestrianisation in context of urban spaces it leads to generate urban spaces that are sustainable and liveable by refining quality of life for residents of urban spaces.

# 3.1 Types of Pedestrianisation

There are different type and methods on the pedestrianisation of urban spaces regarding to the problem of the context and aim of the projects in urban spaces the methods of applying one of them might be different in different contexts:

# A-Full time pedestrian streets

In this method of design of streets for urban spaces the main aim in to increase and highlight the social activity and livability of public urban spaces in sum part of the city. Therefore, the method of design is based on abandoning the vehicular traffic inside of the streets. It means that the streets will just belong to the pedestrians and only emergency service vehicles will be allow to enter to Full time pedestrian streets.









Figure 2. Full time pedestrian streets.

#### B- Part-time Pedestrian Streets

There are some pedestrian streets which are allow for vehicles to come streets for one specific time. In this kind of streets there is no parking spaces for cars along the streets. But loading bays are obtainable.







Figure 3. Examples of Part-time Pedestrian Streets.

# C- Traffic Calming Streets

The last type of streets regarding to pedestrianisation designed to decrease the speed and dominance of road vehicles. In this kind of streets there are no limits for access of motor vehicles. But footpaths for pedestrians extended and parking spaces are reduced as much as possible. In these streets they are using different methods and technique to slow down the speed of cars by using diverse colors and road textures to tell the drivers that they are in traffic calming streets





Figure 4. Examples of Traffic Calming Streets.

#### 4. Why Pedestrianisation Is Required?

There might be a various reasons for applying pedestrianisation principals in the context. As a result of pedestrianisation pedestrian's safety and mobility will increase. Pedestrianisation also has environmental effects by helping to reduce noise and pollution by restricting access of vehicles. It also increase walkability by increasing the quality urban environment. As a result pedestrianisation schemes in the urban context safety and social activity might increase.as a pedestrianisation might create enjoyable atmosphere that people can involve in it from diverse cultural, social contexts. It also effects on the quality of tourism. The study also revealed that pedestrianisation can lead to economical growing of a context.

Pedestrianisation is related to the pedestrian facilities and in order to successfully design of it. The designer should consider that human needs are vary from different culture and background. And the successful design should encompass all of the requirements.

Considering Maslow's hierarchy of needs the study developed a framework (figure 5) which are interoperate suitable to apply and pedestrianisation the Therefore programs. program of pedestrianisation starts from the basic physical requirements in urban spaces such as the basic physical and structural requirements of urban spaces. Then the pedestrianisation should support and increase safety by decreasing vehicular traffic and crime prevention in pubic urban spaces. After the fullfilling the physical needs in the pedestrianisation schemes the other needs which the designer should focus is socialization needs. It means that in the design should be in a way that people easily interacts with each other and also it should prepare a chance of self-actualization.



**Figure 5.** The hierarchy of human needs regarding to walkability (Developed by Author).

Accordingly, Sobri and Sulaiman (2004) believes that participation of a large community with the body of local institution can be able to create more pedestrian friendly, responsive environment with high quality therefore it reveals the significance activities of pedestrian environmental configuration. In this regard, Qualitative assessment of Pedestrian Flow are possible by A) Ability to walk B) Freedom to pass. C) Adjournment at signalized intersections. D) Ability to cross a stream of pedestrians. E) Ability to move without conflicts. F) Freedom to select a desired speeds. As a result, the study proposed to categorize the compensations pedestrianisation in three main category:

#### 4.1 Environmental Impacts of Pedestrianisation

Considering the effects of pedestrianisation on physical objective environment it would be possible to mention that decrease noise and air pollution by reducing the number of vehicles around the pedestrianized area. Pedestrianisation by preparing the opportunity to



walk as one of the modes of transportation without any need to oil, so pedestrianisation can reduce fuel consumption as well.

Pedestrianisation also prepares opportunities for additional planting areas and improving landscaping and street furniture and as a result of pedestrianisation it's possible to conclude that it helps to create a better environment and beautify the local streets.

#### 4.2 Economic Impacts Pedestrianisation

Pedestrianisation by decreasing heavy motor vehicle traffic leads to large economic saving in term of air pollution and medical expenses due healthy environment that urban environment might prepares for its environment. With less car traffic and fewer pollution once pedestrianisation, there are often a discount in prices incurred. Consequently, the less air pollution will lead to the less interrelated medical costs. From the other hand by increasing the number of people which come to use of the spaces due to the opportunity which pedestrianisation prepares by walkability will increase retails income in that area. From the other hand the role of rental income and also increase. occupancy rate will pedestrianized spaces people will welcome food retails and coffee shops. From the other hand the pedestrianized streets are also welcome to tourists to come and enjoy the quality and potential that the environment might propose for its users.

# 4.3 Social Impacts of Pedestrianisation

The application of the rules and principals of pedestrianisation might have a number of social impacts. Firstly it increase walkability. As a result of walkability people will have the opportunity of social interaction with each other it will help them to be familiar with people and culture around them. "Pedestrianized streets in many cities also served as cultural and entertainment plazas where people meet and greet not only during ordinary days but also during holidays and festive seasons as well. Free of vehicle Traffic Street, in many cases by landscaping, street furniture and sidewalks, help to create a comfortable environment for people to engage them in various social activities." (Iranmanesh, 2008) Pedestrianisation can also by increasing separation vehicles from peoples lead to the safety in urban spaces.

# 5. Walkability and its Relation with Pedestrianisation

Walkability is a quantity of how friendly an area is to walk in that environment (?). Walkability has many economic, health, and environmental and benefits. Factors which effects on walkability contain traffic and road conditions, sidewalks or pedestrian right-of-ways, building accessibility, and safety, land use patterns and quality of footpaths . Walkability which is one of the strategies of pedestrianisation prepare many community and individual health benefits. As an example the chances for increasing social interaction by increasing the number of friends in social environment. From the other hand, since, more people watching and walking over street it will reduced crime. Consequently, Walkability will lead to increased volunteerism and increased sense of pride. "Walkability has also been found to have many economic benefits, including accessibility, cost savings both to individuals and to the public, increased efficiency of land use, increased liveability, economic benefits from health, improved public and economic development, among others." (Refaat and Kafafy 2014).

Considering the definition of "walkability" in the dictionary of Merriam Webster Which refers to "suitability for walking" it prepares easily walking to different places.in this regard, Abley & Turner(2011) believes that the environmental configuration can prepare the main role in the creating an suitable status for walking". Consequently, based on MARC report (1998) "Walkability is the quality of walking conditions and the degree to which the built environment encourages walking by providing pedestrians a safe, comfortable, convenient and appealing travel corridor"

To be able to assess the interrelation between walkability and pedestrianisation it's necessary to mention that walkability is part of strategy for pedestrianisation of the environment. Pedestrianisation strateay needs the concentration of different dimension of urban design from social, economic, environmental and morphological dimension. So it looks a kind of master plan which needs to assess and evaluate the context before applying in the context. From the other hand, according to the definition in previous paragraphs walkability is qualitative assessment of the environments to assess how pedestrianisation is successful in urban environment.in the following figure 4 you may see successful examples of applying pedestrianisation principals in urban context.



Pedestrianisation increase the quality of urban environment.



Figure 6. Examples of applying pedestrianisation principals in urban spaces.

# 6. Concepts for Improving Walkability:

The study on NZTA (2009) on the principals of improving the pedestrian environment reveals four main classification in this literature which are highly effects of the applied context. These potentials are A) shared zones and sharing the main street Living streets, pedestrian precincts. Below paragraphs explains these concepts in detail. Understanding the component of each classification will help to comprehend the diverse ways and methods for improving the walkable urban spaces.

# Living streets

The idea of living streets (LS) refers to the fact that Streets must designed with community and living interface. It objectives of LS is to create an increase the quality of life and urban environment by creating a balance between pedestrians and cyclists with cars, residents, businesses. Therefore LS will lead to greater rage of street and community activity.

LS may include:

A) Designing soft and hard landscape area. B) Methods of Traffic-calming. C) Designing places for social activity which are inclusive for all range of peoples. D) Designing with the purpose of mixed activities. E) Designing public art, and essential requirements of street infra-instructors. F) Increasing infrastructures of lightening in the night time. In theory the idea of LS can be applicable to any other streets. Therefore there is always a solution for designing a livable streets.

#### Pedestrian precincts (PP)

Approximately all pedestrian places designed in such a way that to limit the access of vehicles to the pedestrianized area. There are four type of PP which are:

A. Using of alleys and lanes.

- B. Modified PP which in this case one block is locked for only pedestrian use.
- C. cross-streets and several blocks are closed.
- D. Plaza



Figure 7. Examples for strategy Pedestrian precincts (PP) streets.

The strategy of PP are most helpful if we had a high number of pedestrian and/or vehicle



conflicts, heavy pedestrian activity, retail or mixed development. Therefore, the access should design in such way that to emergency services.

#### **Shared Zones**

Shared zone (SZ) is a method to apply and regenerate Living Street in the streets which entering the vehicles to the area are inevitable.in this regard the will be specific restrictions for vehicles wile enterin shared Zones such as speed limits.

"Shared zones are most suitable for streets and compact areas with a low demand for through traffic movement. Their maximum size is restricted by the need to maintain response times for emergency services and to limit the extent of roadway that must be negotiated at low speeds by motorists accessing their properties." (Gerrard, 2005). Figure 8 illustrates some examples of shares zones in urban spaces.



Figure 8. Examples of shares zones in urban spaces.

#### **Sharing the Main Street**

Sharing the main streets refers to the idea of peaceful coexistence of pedestrians and cars next to each other. Therefore the design strategy for main streets by considering the principals of sharing the main streets refers to the Ida of improving quality of street environment and safety for all people (Grant, et all 2005). In this kind of street there are some concern which needs to consider while designing it:

A. Businesses should design in such a way that to increase vitality and livability.

B .preparing a situation for pedestrian for crossing safely.

C-there should be able of possibility for visitors of street to park along the street.

D-there should be parking spaces for trucks for loading and unloading.

E- Cyclists and Motorists needs to move safely and slowly.

#### 6. Case Study

Salamis rode of Famagusta selected as a case study. Since the area has lots of problems regarding to walkability the strategy pedestrianisation is required to apply in the context. In this regard, experimental research method have been used as a methodology for assessment of the problems regarding to walkability.

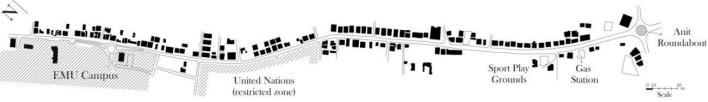


Figure 9. The location of Salamis Street in Famagusta town.

The study realized that the streets and pedestrian walkways are not in standard size and dimension. In this regard the proportion of street organization

has different variety which increase the problem of walkability in urban spaces (See Figure 10).



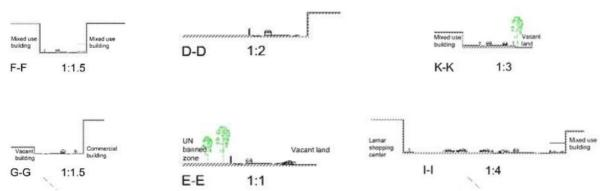
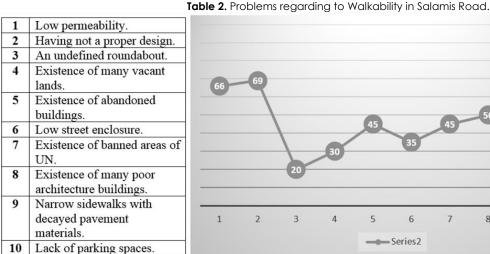
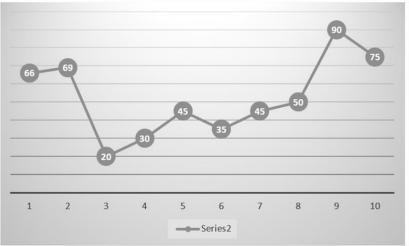


Figure 10. Various street proportions in Salamis Road.

Considering the theretical fraimwork of the research the study investigate major physical problems of Salamis road of Famagusta regarding to walkability. Considering the theoretical framework of the research the study prepare 10 main question which asked from the residence ans passenger of salamis road to assess

the level and quality of walkability in urban spaces. The questioners distributed in the slalamis rods between the pedestrians. Finally 81 auestioners collected from them. average/mean of each question revealed in Table 2.





## 7. Discussion

Literature of pedestrianisation in public urban spaces revealed that increasing the quality of public urban spaces by respecting to the Maslow's hierarch of needs will leads to increase of the walkability the urban spaces. Pedestrianisation also can be as a good methodology to increase walkability in the context. Salamis road is a good example to show that the lack of principals of pedestrianisation might lead to catastrophic in the cities. The experimental study have been conducted to Salamis road of Famagusta by 10 questions regarding to the problems of walkability. 90 percent of the respondents believes that the major problem in the street is damaged pavement materials and narrow sidewalk. Based

on the analysis of the question, they believes that the street does not have a proper design. The idea refers to the fact that the city doesn't have any specific master plan. Lack of public spaces is also another problems which creates lots of problems for its users by decreasing safety. Existence of UN area are and the lack of

Enclosure in street environment leads also to the main problems of walkability for its users.

# 7.1 Difficulties in Creating Walkable Streets in Salamis Streets

As a discussion the study revealed the main Difficulties in Appling the principals of pedestrianisation in the Salamis Road in Famagusta.



**Table 3.** Difficulties in creating walkable streets in Tehran and proposed solutions.

Difficulties	Solutions		
Non-awareness of citizens; duty of people	Defining the importance and characteristics of		
and the local government regarding the	walkable streets in the domain of urban		
advantages of walking and walking streets	livability and economic growth		
Famagusta's citizens overuse private cars	Development of public transportation and		
for intercity trips	providing for necessary facilities and financing		
Unsuitable location of walkable streets	Establishing a technical committee for walking		
	streets, composed of beneficiary organizations		
	for locating, approving plans and supervision		
	of their implementation		
Some incorrect beliefs in a few people	Defining public advantages resulting from the		
	creation of car-free zones, especially as a		
	Means for increasing social ties.		
Creation of inharmonic land uses	Paying attention to areas with high potential in		
	non-central new neighborhoods		
Partial and one-dimensional attitude in	Creation of consensus among experts and		
definition of pedestrian-oriented projects.	influencing organizations via proposed		
	technical committee		
Little experience in creating pedestrian	Increasing the number of pedestrian-oriented		
streets in Famagusta Municipalities.	projects to be implemented at different scales		

Regarding to these problems in the city of Famagusta which completely suffering from lack of pedestrianized streets. It seems that there should be some polices for increasing quality of urban pedestrian streets.

Table 4. Polices for increasing quality of urban pedestrian streets.

Table 4. Polices for increasing quality of urban peo	destrian streets.		
Designing policies	Components	Components	
- Protect pedestrians against accidents by designing alternatives			
- proper site selection for pedestrian streets			
- building responsive places by designing alternatives			
- illumination	Aestheticy	(objective	
- directive tools and signs	approach)		
- desirable image			
- regarding human scales			
- bump removing			
- local materials, appropriate with climate			
- participation and vitality			
- respect interest groups by considering their opinion			
- predicting places for special events			
- urban furniture			
- protect valuable historic buildings			
- Legibility			
- comfort	Aestheticy	(subjective	
- safety by designing alternatives	approach)	-	
- low traffic volume			
- predicting resting facilities			
- sense of place, meaning, perception			
- hygiene			
- spatial identity			
- signs and symbols			
- Improving public transportation	Environmental		
- a network of pedestrian streets			
- linked greeneries to walkways			
- temperature and humidity, climate, wind			
- desirable landscape			
- local trees and plants			
- removing pollution origins			
- 24 hours landuses			
- encourage citizens to use public transportation			
- designing a movement pattern			
- recreational facilities			
- People attendance days and nights	Functional		
- Considering gender in designing			
- Various landuses, with attention to consistency and harmony			
-Involving all groups of people in designing			

Thesis policies theoretically developed. In order to apply in the context there should also be a

methodological proposal to apply in the context. The following table prepare a comprehensive context for architecture and urban designer to



use all of them to apply in the context. The indicators and proposals developed based on the literature review.

Table 5. Methodological proposal of designing pedestrian urban spaces with the focus of salamis road.

Inclusive dimensions	Quality components of sustainable city designing			
Social interactions, survival, respect, celebrating the city, memories, customs, distinctive spots(Risser,Chaloupka,2010) Social and cultural			Aestheticy (subjective approach)	
Ecological sustainability related to drainage and wastes, air and sound pollution, traffic and greeneries (Risser,Chaloupka,2010)				
Net income, life standards, retails, land value Economic (Risser,Chaloupka,2010)				
Traffic control, directive signs and tools, proper removing, up leveled walk ways with streets				
Designing features, related to street networks, pedestrian streets and sidewalks (Risser,Chaloupka,2010).	Comfort		Aestheticy	
Designing features, related to crime, landuses, attendance, violence (Risser,Chaloupka,2010)	Safety	Individual needs	(objective approach)	
Variety, proximity of landuses, pedestrian streets network, related buildings (Risser,Chaloupka,2010)	Access			
Dynamism, time and responsibility (Risser,Chaloupka,2010)	Feasibility			
Diversity and complexity, scale, aestheticy, vitality (Risser, Chaloupka, 2010)	Desirability			
Low air and sound pollution, safety, greenerie neighborhoods(Fruin.2004)(Longo, 2004)	Environmental			
Omitting cars from urban spaces and developing v 2004)				
Traffic management using public transportation (Fr				
Accessible for all groups with any age, gender, ab accidents, charisma and diversity, various facilities	Functional			

## 8. Conclusions

The main aim of pedestrian streets is to design public spaces with high priority for pedestrians. In pedestrianized streets vehicles entrance to the area are abandoned. Therefore designing a pedestrianize street will increase vitality and livability of urban spaces. In the case of Salamis Road which is suffering from lack of walkable public urban spaces should reinforced with basic urban infrainsructurs such as public transportation, parking lots, urban furniture and fixtures should also organized. The pedestrian

pathways should also linked and connect with each other in such a way that easily usable for disables as well.

The study conclude that increasing quality of urban spaces and street connectivity and finally applying at the principals of walkability will have direct effect in increasing the walkability of urban spaces.

The outcomes of this paper offers initial indication to highlight the meaning of "Including street connectivity" regarding to walkability of urban spaces. Therefore, the primary elements of



walkability should support and organize in such a way that to increase safety in urban spaces.

Regarding to the research question the study highlighted the fact that walkability is the result of pedestrianisation program. It means pedestrianisation considers broad area in urban design from social to economical to find a solution to increase the quality of urban environment. As a result of increasing quality of urban environment regarding to and furniture infrastructure and fixtures, walkability in urban spaces will increase.

### **Acknowledgement**

This research did not receive any specific grant from funding agencies in the public, commercial, or not-for-profit sectors.

#### **References**

- Appleyard, Donald. (1981). Livable Streets.
  Berkeley: University of California Press.
  Available at:
  <a href="https://www.amazon.com/Livable-Streets-Donald-Appleyard/dp/0520047699">https://www.amazon.com/Livable-Streets-Donald-Appleyard/dp/0520047699</a>
- Gehl, Jan. (1987). Life between Buildings: Using Public Space. New York: Van nor strand Reinhold. <a href="https://islandpress.org/books/life-between-buildings">https://islandpress.org/books/life-between-buildings</a>
- Fruin, J., (1971). Pedestrian Planning and Design, NewYork: Metropolitan Association of Urban Designers and Environmental Planners. <a href="https://trove.nla.gov.au/work/14893042?q&versionld=25268257">https://trove.nla.gov.au/work/14893042?q&versionld=25268257</a>
- Iranmanesh, N.(2008). Pedestrianisation a great necessity in urban designing to create a sustainable city in developing countries, 44th ISOCARP Congress. <a href="http://www.isocarp.net/Data/case\_studies/1130.pdf">http://www.isocarp.net/Data/case\_studies/1130.pdf</a>
- John Pucher and Lewis Dijkstra. (2000). Making Walking and Cycling Safer: Lessons from Europe. Transportation Quarterly, Vol. 54, and No. 3. <a href="http://www.alanparker-pest.org/Publications20002004files/ATRFpaperAP01.pdf">http://www.alanparker-pest.org/Publications20002004files/ATRFpaperAP01.pdf</a>
- John Pucher and Lewis Dijkstra. (2003). Promoting Safe Walking and Biking to Improve Public Health: Lessons From The Netherlands And Germany. American Journal of Public Health, Vol. 93, No. 9, pp. 1509-1516. https://doi.org/10.2105/ajph.93.9.1509
- Simpson, B, J. (1988); City Center Planning and Transport. England, Van strand Vein bold. https://trid.trb.org/view/291249
- Refaat, H., Kafafy,N.(2014). Approaches and Lessons for enhancing walkability in cities: a

- Landscape Conceptual Solution for Talaat Harb Street, Cairo. International Journal of Education and Research, 2 (6). 301-322. http://www.ijern.com/journal/June-2014/24.pdf
- Syed Sobri Zubir, Wan Azhar Sulaiman. (2004). Initiatives and Intervention in Promoting Pedestrianization in the Historic City of Melaka, Malaysia. The Fifth International Conference on Walking in the 21st Century Copenhagen, Denmark.
  - https://www.researchgate.net/publication/24 2213685 Initiatives and intervention in promoting pedestrianization in the historic\_city\_of\_Melaka Malaysia
- MARC .(1998). Creating Walkable Communities: A guide for local governments, *Planning*
- Commissioners Journal, Available at: www.bikewalk.org/pdfs/ncbwpubwalkablec omm.pdf (December 18th, 2015).
- Longo, G, Brambilla, R. (2004). Pedestrian-zones: a design guide, time-saver standards for urban design. Donald Watson, Alan Plattus. <a href="https://www.accessengineeringlibrary.com/b">https://www.accessengineeringlibrary.com/b</a> rowse/time-saver-standards-for-urban-design
- Gerrard B., Still B. and Jopson A. (2001). The impact of road pricing and workplace parking levies on the urban economy: results from a survey of business attitudes. *Environment and Planning* A, 33(1), 1985-2002. https://doi.org/10.1068/a3412
- Grant J, Tolley R, Flannigan N. (2005). Encouraging and Increasing Walking: A policy document for the City of Yarra, City of Yarra. Yarra press. https://www.google.com/url?sa=t&rct=j&q=&esrc=s&source=web&cd=1&cad=rja&uact=8&ved=2ahUKEwidseiMtMLfAhXFLIAKHbAhD0wQFjAAegQICRAC&url=https://www.yarracity.vic.gov.au%2F-%2Fmedia%2Ffiles%2Fthe-area%2Fgetting-around%2Fencouraging-and-increasing-walking-strategy-2005.pdf&usg=AOvVaw3I9ZtxdraRT1JOwoy1a
- Risser, R. and Chaloupka, C. (2010). Need. Paper for PQN Working Group 4, August 2010. In: PQN Final Report – part B.5 Policy process. Wal k21, Cheltenham.

**ICD** 

New Zealand Transport Agency. (2009) .pedestrian planning and design guide [PDF] file, Available at: <a href="https://www.nzta.govt.nz/resources/pedestria">https://www.nzta.govt.nz/resources/pedestria</a> n-planning-guide/